

Citation: Villaseñor-Derbez JC, Aceves-Bueno E, Fulton S, Suarez A, Hernández-Velasco A, Torre J, et al. (2019) An interdisciplinary evaluation of community-based TURF-reserves. PLoS ONE 14(8): e0221660. https://doi.org/10.1371/journal. pone.0221660

Editor: Cristina Linares, University of Barcelona, SPAIN

Received: May 17, 2019

Accepted: August 12, 2019

Published: August 23, 2019

Copyright: © 2019 Villaseñor-Derbez et al. This is an open access article distributed under the terms of the <u>Creative Commons Attribution License</u>, which permits unrestricted use, distribution, and reproduction in any medium, provided the original author and source are credited.

Data Availability Statement: All data and code are available in a GitHub repository at: https://github. com/jcvdav/ReserveEffect.

Funding: JCVD received funding from UCMexus -CONACyT (CVU 669403) and the Latin American Fisheries Fellowship Program. SF, AS, AHV and JT were funded by the Marisla Foundation (20190231), the Walton Family Foundation (2017-1469), the Summit Foundation (20190091), and the Oak-MARFund (RG-OAKCOBI-2017). FM was supported by NSF-CNH (DEB-1212124) and NSF **RESEARCH ARTICLE**

An interdisciplinary evaluation of communitybased TURF-reserves

Juan Carlos Villaseñor-Derbez¹[•]*, Eréndira Aceves-Bueno^{1,2}[•], Stuart Fulton^{3†}, Alvin Suarez^{3†}, Arturo Hernández-Velasco^{3†}, Jorge Torre^{3†}, Fiorenza Micheli^{4†}

1 Bren School of Environmental Science & Management, University of California, Santa Barbara, Santa Barbara, CA, United States of America, 2 Nicholas School of the Environment, Duke University, Beaufort, NC, United States of America, 3 Comunidad y Biodiversidad A.C., Guaymas, Sonora, Mexico, 4 Hopkins Marine Station and Stanford Center for Ocean Solutions, Stanford University, Pacific Grove, CA, United States of America

So These authors contributed equally to this work.

‡ These authors also contributed equally to this work.

* juancarlos@ucsb.edu

Abstract

Coastal marine ecosystems provide livelihoods for small-scale fishers and coastal communities around the world. Small-scale fisheries face great challenges since they are difficult to monitor, enforce, and manage, which may lead to overexploitation. Combining territorial use rights for fisheries (TURF) with no-take marine reserves to create TURF-reserves can improve the performance of small-scale fisheries by buffering fisheries from environmental variability and management errors, while ensuring that fishers reap the benefits of conservation investments. Since 2012, 18 old and new community-based Mexican TURFreserves gained legal recognition thanks to a regulation passed in 2012; their effectiveness has not been formally evaluated. We combine causal inference techniques and the Social-Ecological Systems framework to provide a holistic evaluation of community-based TURFreserves in three coastal communities in Mexico. We find that, overall, reserves have not yet achieved their stated goals of increasing the density of lobster and other benthic invertebrates, nor increasing lobster catches. A lack of clear ecological and socioeconomic effects likely results from a combination of factors. First, some of these reserves might be too young for the effects to show (reserves were 6-10 years old). Second, the reserves are not large enough to protect mobile species, like lobster. Third, variable and extreme oceanographic conditions have impacted harvested populations. Fourth, local fisheries are already well managed, and while reserves may protect populations within its boundaries, it is unlikely that reserves might have a detectable effect in catches. However, even small reserves are expected to provide benefits for sedentary invertebrates over longer time frames, with continued protection. These reserves may provide a foundation for establishing additional, larger marine reserves needed to effectively conserve mobile species.

BioOce (1736830). The funders had no role in study design, data collection and analysis, decision to publish, or preparation of the manuscript.

Competing interests: The authors have declared that no competing interests exist.

Introduction

Marine ecosystems around the world sustain significant impacts due to overfishing and unsustainable fishing practices [1-3]. In particular, small-scale fisheries face great challenges since they tend to be hard to monitor and enforce, given the large number of participants, heterogeneity in fleet, gears, and targeted species; as well as seasonality and geographical distribution [4, 5]. One of the many approaches taken to improve the performance of coastal fisheries and health of the local resources is through the implementation of Territorial Use Rights for Fisheries (TURFs) that contain no-take marine reserves [6-8].

TURFs are a fisheries management tool in which a well-defined group of fishers (*e.g.* fishing cooperatives) have exclusive access to an explicitly delimited portion of the ocean. They promote a sense of stewardship and incentivise resource users to sustainably manage their resources [9–11]. On the other hand, no-take marine reserves (marine reserves from hereinafter) are areas where all extractive activities are off-limits. These can be implemented to protect biodiversity but also as fishery management tools to aid in the recovery of marine stocks. These instruments can be combined by establishing a marine reserve within a TURF, thus making them TURF-reserves [6–8].

Conservation science has shown how well implemented and enforced marine reserves may lead to increased biomass, species richness, and abundance within the protected regions [12, 13], and that these may have a series of additional benefits such as mitigation and adaptation to climate change effects, protection from environmental variability, and fisheries benefits [14–16]. Likewise, research on TURFs has shown that these areas have higher abundance of targeted species than sites operating under open access and even similar to that of marine reserves [9, 17]. The benefits resulting from reserves established within TURFs (*i.e.* TURF-reserves) should be captured exclusively by the group of fishers with exclusive access [7]. Although in theory these systems are expected to be successful [18], there is little empirical evidence of their effectiveness and the drivers of their success.

Recent changes in fisheries regulation in Mexico provide a ripe opportunity to study the effectiveness of community-based TURF-reserves in small-scale fisheries. In Mexico, a legal framework created in 2012 allows fishers to request legal recognition of community-based reserves as "Fish Refuges" (*Zona de Refugio Pesquero*, described in more detail below; [19]). Since 2012, 45 old and new marine reserves have gained legal recognition as Fish Refuges. Of these, 18 were originally implemented within TURFs. However, their effectiveness has not yet been reported in the scientific literature.

Marine reserves have largely been evaluated from an ecological perspective, focusing on ecological indicators such as biomass and species richness or spillover [12, 13, 16]. However, TURF-reserves are intricate social-ecological systems, often implemented with a combination of ecological and social objectives. A customary evaluation of TURF-reserves is unlikely to provide an accurate representation of the changes, benefits, and limitations of such an intervention.

The objective of this work is twofold. First, to provide a holistic evaluation of the effectiveness of community-based TURF-reserves in terms of the changes in biological and socioeconomic indicators and the governance settings under which these develop, which may inform similar processes in other countries. The second objective is to identify opportunities where improvement or adjustment might lead to increased effectiveness of these reserves. We combine causal inference techniques and the Social-Ecological Systems (SES) framework to evaluate community-based TURF-reserves in three coastal communities in Mexico. Our work highlights the benefits of taking an interdisciplinary approach to marine reserve evaluation, and provides a robust evaluation of TURF-reserve effectiveness that may inform adaptive management and future interventions.

Methods

TURF-reserves in Mexico

Community-based marine reserves that are implemented within TURFs are a form of TURFreserve, voluntarily established and enforced by local communities. Community-based spatial closures occur elsewhere, like the *kapu* or *ra'ui* areas in the Pacific Islands [20, 21]. This bottom-up approach can increase compliance and self-enforcement, and reserves can yield benefits similar to systematically-designed reserves [18, 22]. However, community-based reserves can be hard to enforce if they are not legally recognized. In such conditions, TURF fishers must rely on the exclusive access of the TURF to maintain high levels of compliance.

In an effort to bridge this normative gap, Mexican Civil Society Organizations (CSOs) served as a link between fishers and government, and helped create a legal framework that solves this governance issue: Fish Refuges [19]. Fish Refuges can be implemented as permanent, temporary or partial reserves, which can protect one, some, or all resources within their boundaries. One of the ways in which fishing communities have taken advantage of this new tool is by implementing temporary marine reserves within their TURFs with a defined expiration date (often five years). When the expiration date is reached, fishers can chose to open the reserves to fishing or re-establish them. Our work focuses on Fish Refuges implemented as community-based TURF-reserves in small-scale fisheries.

The most common setup of community-based TURF-reserves in Mexico is the following. Fishers from a given community assemble into a fishing cooperative which has exclusive fishing rights over a spatially delimited area (*i.e.* TURFs shown as blue polygons in Fig 1A). Each TURF is exclusively fished by one cooperative, and each community usually hosts no more than one cooperative. The profits from each TURF are shared amongst all fishers from the cooperative [11, 23]. Fishing cooperatives interested in implementing marine reserves within their TURFs (*i.e.* TURF-reserves) work with CSOs to design them. Fishers then ask the government to grant legal recognition to their TURF-reserves as Fish Refuges, as stated in the 2014 regulation [19].

Study areas

We evaluate three community-based no-take TURF-reserve systems implemented in Mexican TURF-managed fisheries (Fig 1A). The first one was created by the *Buzos y Pescadores de la Baja California* fishing cooperative, located in Isla Natividad in the Baja California Peninsula (Fig 1B). At present, the main fishery in the island is the spiny lobster (*Panulirus interruptus*), but other resources like finfish, sea cucumber, sea urchin, snail, and abalone are also an important source of income. In 2006, the community decided to implement two marine reserves within their fishing grounds. The objective of these reserves was "to protect and recover stocks of commercially important invertebrate species"; mainly lobster and abalone. The reserves were implemented and enforced by the community since 2006, but obtained legal recognition in 2018 [24].

The other two TURF-reserve systems are located in Maria Elena and Punta Herrero, in the Yucatan Peninsula (Fig 1C). In contrast with Isla Nativdad, which hosts a well-established fishing community, Maria Elena is a fishing camp visited intermittently during the fishing season that belongs to the *Cozumel* fishing cooperative. Punta Herrero is home to the *José María Azcorra* fishing cooperative, and similar to Isla Natividad hosts a small community. Their main fishery is the Caribbean spiny lobster (*Panulirus argus*), but they also target finfish in the

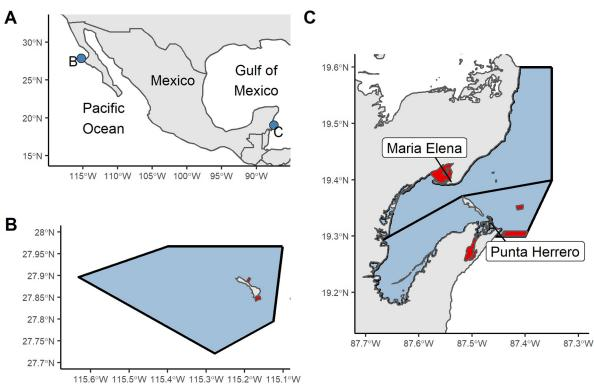


Fig 1. Location of the three coastal communities studied. (A) Isla Natividad (B) is located off the Baja California Peninsula, Maria Elena and Punta Herrero (C) are located in the Yucatan Peninsula. Blue polygons represent the TURFs, and red polygons the marine reserves.

https://doi.org/10.1371/journal.pone.0221660.g001

off-season. Maria Elena and Punta Herrero established eight and four marine reserves in 2012 and 2013, respectively. These reserves have been legally recognized as Fishing Refuges since their original implementation [25, 26] and subsequent re-establishments in 2017 [27].

These communities are representative of their region in terms of ecology, socioeconomic, and governance aspects. Isla Natividad, for example, is part of a greater group of fishing cooperatives belonging to a Federation of Fishing Cooperatives. This group has been identified as a cohesive group that cooperates to better manage their resources [11, 23, 28]. Likewise, Maria Elena and Punta Herrero are representative of fishing cooperatives in the Mexican Caribbean, which are also part of a regional Federation. Together, these three communities provide an accurate representation of other fishing communities that have been historically managed with TURFs in each of their regions. While each region has additional communities that have established community-based TURF-reserves, available data would not allow us to perform the indepth causal inference analysis that we undertake. Yet, given the similarities among communities and the socioeconomic and governance setting under which they operate, it is safe to cautiously generalize our insights to other similar community-based TURF-reserves in Mexico and elsewhere.

The regulation governing the implementation of Fish Refuges states that these are fishery management tools intended to have conservation and fisheries benefits [19]. For this reason, the main portion of our analyses focuses on a series of biological and socioeconomic indicators that may respond to reserve implementation. However, the effectiveness of conservation and fisheries management interventions also depends on the social and governance structures in place. We therefore incorporate a reduced version of the Social Ecological Systems framework

[29] and evaluate variables and indicators known to aid and hinder the effectiveness of management interventions in conservation and fisheries. The incorporation of the SES is not intended to relate different levels of governance with reserve effectiveness, but rather to provide context on the social-ecological system in which reserves develop. The following two sections describe our data collection methods and analyses.

Data collection

We use three main sources of information to evaluate these reserves across ecological, socioeconomic, and governance dimensions. Biological data come from the annual ecological monitoring of reserve and control sites. Reserve sites are areas where no fishing occurs. Control sites are areas that meet the following criteria: i) habitat characteristics are similar to the corresponding reserves, ii) presumably had a similar probability of being selected as reserves during the design phase, iii) are located within the TURF, where fishing occurs, and iv) are not directly adjacent to the reserves to avoid confounding due to spillover effect (sites were at least 1 km apart). We focus our evaluation on sites where data are available for reserve and control sites, before and after the implementation of the reserve. This provides us with a Before-After-Control-Impact (*i.e.* BACI) sampling design that allows us to capture and control for temporal and spatial dynamics and causally attribute the changes to the reserve [30–34].

The biological data are collected by members from each community and personnel from the Mexican CSO *Comunidad y Biodiversidad* (COBI). Trained divers record species richness and abundances of fish and invertebrate species along replicate transects (30×2 m each) at depths 5-20 m in the reserves and control sites [35-37]. Size structures are also collected during fish surveys, where divers estimate fish length to the nearest centimeter. All sites were surveyed annually, and at least once before implementation of the reserves. A summary of sampling effort and time series, as well as species checklist, are shown in the supplementary materials (Tables A-B, Figs A-D, and Tables I-J in S1 Text).

Socioeconomic data contain monthly lobster landings (Kg) and revenues (in Mexican Pesos; MXP) for TURF-managed cooperatives with and without marine reserves. These were requested from the National Commission for Aquaculture and Fisheries (*Comisión Nacional de Acuacultura y Pesca*; CONAPESCA) via the access to information act. In this case our treated unit are the cooperatives (*i.e.* communities) that have implemented a reserve within their TURF, and the controls are adjacent communities that have a TURF but did not implement a reserve. Cooperatives incorporated in this analysis have similar number of members, belong to larger regional-level Cooperative Federations, and are exposed to the same markets and institutional frameworks, making them plausible controls [11, 23, 38]. Landings and revenues were aggregated at the cooperative-year level, and revenues were adjusted to represent 2014 values by the Consumer Price Index for Mexico [39]. A table with summary statistics and time series for this data are provided in the supplementary materials (Table C and Fig E in S1 Text).

Data for the evaluation of the SES were collected at the community-level, and focused on the Resource Systems, Resource Units, Actors, and Governance System (Table 1). Data come from official documents used in the design, creation, and implementation of the marine reserves. These include the technical studies that the cooperatives submit when they request recognition of their reserves, as well as the official enactments [24–26]. We also complimented information based on the authors' experience and knowledge of the communities (RS5, RU5, A3, GS6.2, GS99.1, GS9.2, and GS10.1). In Table 1, the alphanumeric codes follow [40], and an asterisk denotes variables incorporated based on [41] and [42].

Table 1. Variables for the social-ecological system analysis.

Variable	Narrative	
Resource System (RS)		
RS2—Clarity of system boundaries: Clarity of geographical boundaries of TURF and reserves	Individual TURF and reserve boundaries are explicitly outlined in official documents that include maps and coordinates. Reserve placement is decided by the community. Fishers use GPS units and landmarks.	
RS3—Size of resource system: TURF Area (Km ²)	IN = 889.5; ME = 353.1; PH = 299.7	
RS3—Size of resource system: Reserve area (Evaluated reserve area; $\rm Km^2$)	IN = 2 (1.3); ME = 10.48(0.09); PH = 11.25 (4.37)	
RS4.1—Stock status: Status of the main fishery	Lobster stocks are well managed, and are (IN) or have been (ME, PH) certified by th Marine Stewardship Council.	
*RS5—Age of reserves: Years since reserves were implemented	IN = 12; ME = 6; PH = 5	
Resource Unit (RU)		
RU1—Resource unit mobility	Adult spiny lobsters can move between 1 and 10 Km, while larvae can have displacements in the order of hundreds of Km (Aceves-Bueno et al., 2017; Green et al., 2017).	
RU5—Number of units (catch diversity): Number of targeted species	Lobster is their main fishery of these three communities, but they also target finfish (2 spp each). Additionally, fishers from Isla Natividad target other sedentary benthic invertebrates (4 spp).	
Actors (A)		
A1—Number of relevant actors: Number of fishers	IN = 98; ME = 80; PH = 21	
*A3—Isolation: Level of isolation of the fishing grounds	Their fishing grounds and reserves are highly isolated and away from dense urban ce IN lies 545 Km south from Tijuana, and ME and PH 230 Km south from Cancun, wh the nearest international airports are located.	
Governance system (G)		
GS6.1.4.3—Territorial use communal rights: Presence of institutions that grant exclusive harvesting rights	Each community has exclusive access to harvest benthic resources, including lobster. These take the form of Territorial User Rights for Fisheries granted by the government to fishing cooperatives.	
GS6.2—Operational rules: Rules implemented by individuals authorized to partake on collective activities	Fishers have rules in addition to what the legislation mandates. These are: larger minimum catch sizes, lower quotas, and assigning fishers to specific fishing grounds within their TURF.	
GS9.1—Social monitoring: Monitoring of the activities performed by cooperative members and external fishers	Fishing cooperatives have a group (Consejo de vigilancia) that monitors and enforces formal and internal rules. They ensure fishers of their fishing cooperative adhere to the established rules, and that foreign vessels do not poach their TURF and reserves.	
GS9.2—Biophysical monitoring: Monitoring of biological resources, including targeted species	Fishers perform annual standardized underwater surveys in the reserves and fishing grounds. Recently, they have installed oceanographic sensors to monitor oceanographic variables.	
GS10.1—Graduated sanctions	Fishers have penalties for breaking collective-choice rules or fishing inside the reserves. These may range from scoldings and warnings to not being allowed to harvest a particular resource or being expelled from the cooperative.	

IN = Isla Natividad, ME = Maria Elena, PH = Punta Herrero. The presented narrative applies equally for all communities unless otherwise noted. An asterisk (*) denotes variables incorporated into the framework.

https://doi.org/10.1371/journal.pone.0221660.t001

Data analysis

We evaluate the effect that the TURF-reserves have had on four ecological and two socioeconomic indicators shown in Table 2. Recall that reserves were implemented to protect lobster and other benthic invertebrates. However, we also use the available fish and invertebrate data to test for associated co-benefits.

We use a difference-in-differences analysis to evaluate these indicators. This approach is widely used in econometric literature to estimate the average treatment effect of an intervention, like the impact of minimum wage increases on employment rates [43]. In our case it allows us to estimate the effect that the reserve had on each biological and socioeconomic indicator (Table 2) by comparing trends across time and treatments since reserve implementation

Indicator	Units	
Biological		
Lobster density	org m ⁻²	
Invertebrate density	org m ⁻²	
Fish density	org m ⁻²	
Fish biomass	Kg m ⁻²	
Socioeconomic		
Income from target species	M MXP	
Landings from target species	Metric Tonnes	

Table 2. List of indicators used to evaluate the effectiveness of marine reserves, grouped by category.

https://doi.org/10.1371/journal.pone.0221660.t002

[33, 34, 44]. To perform difference-in-differences, we regress the indicator of interest on a dummy variable for treatment, a dummy variable for years, and the interaction term between these with a multiple linear regression of the form:

$$I_{i,t} = \alpha + \gamma_t Year_t + \beta Zone_i + \lambda_t Year_t \times Zone_i + \epsilon_{i,t}$$
(1)

Where year-level fixed effects capturing a temporal trend are represented by $\gamma_t Year_t$, and $\beta Zone_i$ captures the difference between reserve (Zone = 1) and control (Zone = 0) sites. The effect of the reserve is captured by the λ_t vector of coefficients, and represents the difference observed between the control site before the implementation of the reserve and the treated sites at time *t* after controlling for other time and space variations (*i.e.* γ_t and β respectively). Therefore, we would expect this term to be positive if the indicator increases because of the reserve. Finally, $\epsilon_{i,t}$ represents the error term of the regression.

Socioeconomic indicators are evaluated with a similar approach. Due to data constrains, we only evaluate socioeconomic data for Isla Natividad (2000–2014) and Maria Elena (2006–2013). Neighboring communities are used as counterfactuals that allow us to control for unobserved time-invariants. Each focal community (*i.e.* Isla Natividad and Maria Elena) has three counterfactual communities.

$$I_{i,t} = \alpha + \gamma_t Year_t + \beta Treated_i + \lambda_t Year_t \times Treated_i + \epsilon_{i,t}$$
(2)

The coefficient interpretations remains as for Eq 1, but in this case the *Treated* dummy variable indicates if the community has a reserve (*Treated* = 1) or not (*Treated* = 0).

These regression models allow us to establish a causal link between the implementation of marine reserves and the observed trends by accounting for temporal and site-specific dynamics [32]. Since we are interested in the effectiveness of each reserve system, we fit one model for each indicator in each community (*e.g.* there are three models for lobster density, one for each community). This gives us a total of 12 biological model fits and four socioeconomic model fits. Model coefficients were estimated via ordinary least-squares and used heteroske-dastic-robust standard error correction [45]. All analyses were performed in R 3.5.2 and R Studio version 1.1.456 [46]. All data and code needed to reproduce our analyses are available in a GitHub repository at: https://github.com/jcvdav/ReserveEffect.

TURF-reserve systems are inherently intricate social-ecological systems, and their effectiveness must depend on how environmental and social factors combine and interact [7, 29]. When evaluating the effects of TURF-reserves, it is important to consider not only the indicators of interest, but also the governance settings under which a reserve operates. We use the SES framework to qualitatively evaluate each community and create a narrative that provides context for each of them. The use of this framework standardizes our analysis and allows us to communicate our results in a common language across fields by using a set of previously defined variables and indicators. Due to the lack of sufficient information to quantitatively operationalize the social-ecological systems framework for these case studies (as done in [47]), we followed a similar approach to [40], who used the SES framework as a classification system of the available information to qualitatively analyze fisheries systems. We based our variable selection primarily on previous analyses of Mexican fishing cooperatives [40, 47]. We also incorporate other relevant variables known to influence reserve performance, such as age and size of reserve or isolation of the system [41, 42]. Table 1 shows the selected variables, along with definitions and values.

Results

The following sections present the effect that marine reserves had on the biological and socioeconomic indicators for each coastal community. Results are presented in terms of difference through time and across sites, relative to the control site on the year of implementation (*i.e.* the difference-in-differences estimate or effect size λ_t from Eqs 1 and 2). We also provide an overview of the governance settings of each community, and discuss how these might be related to the effectiveness and performance of the reserves.

Biological effects

Indicators showed ambiguous responses through time for each reserve. Fig 2A shows positive effect sizes for lobster densities in Isla Natividad and Punta Herrero during the first years, but

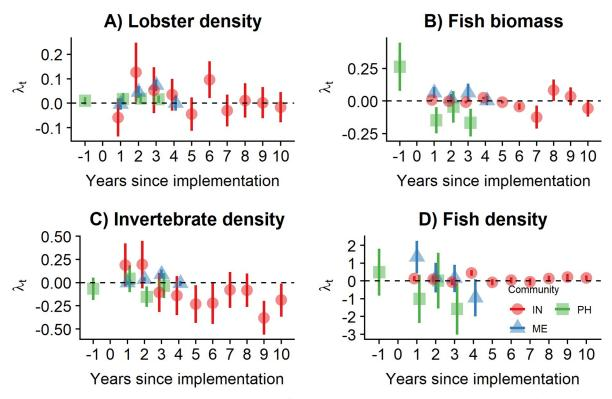


Fig 2. Effect sizes for biological indicators. Points indicate the effect size and error bars are heteroskedastic-robust standard errors. Years have been centered to year of implementation. Colors and shapes denote communities: Isla Natividad (IN; red circles), Maria Elena (ME; blue triangles), and Punta Herrero (PH; green squares). Points are jittered hotizontally to avoid overplotting.

https://doi.org/10.1371/journal.pone.0221660.g002

the effect is eroded through time. In the case of Maria Elena, positive changes were observed in the second and third years. These effects were in the order of 0.01 extra organisms m⁻², but were only significantly different from zero for Maria Elena (p < 0.05). Likewise, no significant changes were detected in fish biomass or invertebrate and fish densities (Fig 2B–2D). Invertebrate and fish densities showed positive trends in all reserves for some years. However, these were not statistically significant. Figures with time series of indicators and tables with model coefficients and main effects are presented in the supplementary materials (Figs A-D and Tables D-F in S1 Text).

Socioeconomic effects

Lobster landings and revenue were only available for Isla Natividad and Maria Elena (Fig 3). For all years before implementation, the effect sizes are close to zero, indicating that the control and treatment sites have similar pre-treatment trends, suggesting that these are plausible controls. However, effect sizes do not change after the implementation of the reserve. Interestingly, the negative effect observed for Isla Natividad on year 5 corresponds to the 2011 hypoxia events [15]. The only positive change observed in lobster landings is for Isla Natividad in 2014 (p < 0.1). The year of post-implementation data for Maria Elena does not show a significant effect of the reserve. Isla Natividad shows higher revenues after the implementation of the reserve, as compared to the control communities, though these changes are only significant for

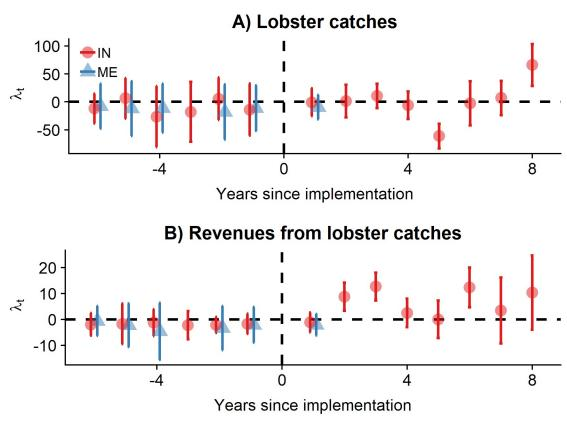


Fig 3. Effect sizes for socioeconomic indicators. Points indicate the effect size and error bars are heteroskedastic-robust standard errors for lobster catches and revenues at Isla Natividad (IN; red circles) and Maria Elena (ME; blue triangles). Years have been centered to year of implementation. Points are jittered hotizontally to avoid overplotting.

https://doi.org/10.1371/journal.pone.0221660.g003

the third year (p < 0.05). Full tables with model coefficients are presented in the supplementary materials (Tables G-H in <u>S1 Text</u>).

Governance

We find that the analyzed communities share similarities known to foster sustainable resource management and increase reserve effectiveness. For example, fishers operate within clearly outlined TURFs (RS2, GS6.1.4.3) that provide exclusive access to resources and reserves. Along with their relatively small groups (A1—Number of relevant actors), Isolation (A3), Operational rules (GS6.2), Social monitoring (GS9.1), and Graduated sanctions (GS10.1), these fisheries have strong governance structures that enable them to monitor their resources and enforce rules to ensure sustainable management [11, 38].

In general, success of conservation initiatives depends on the incentives of local communities to maintain a healthy status of the resources upon which they depend [48]. Due to the clarity of access rights and isolation, the benefits of conservation directly benefit the members of the fishing cooperatives, which have favored the development of efficient community-based enforcement systems. However, our SES analysis also highlights factors that might hinder reserve performance or mask outcomes. While total reserve size ranges from 0.2% to 3.7% of the TURF area, individual reserves are often small (RS3); the largest reserve is only 4.37 km², and the smallest one is 0.09 km². Reserves are also relatively young (RS5). Additionally, fishers harvest healthy stocks (RS4.1), and it is unlikely that marine reserves will result in increased catches.

Discussion

Our results indicate that these TURF-reserves have not increased lobster densities. Additionally, no co-benefits were identified when using other ecological indicators aside from the previously reported buffering effect that reserves can have to environmental variability in Isla Natividad, as well as positive trends in invertebrate and fish densities [15, 34]. The socioeconomic indicators pertaining landings and revenues showed little to no change after reserve implementation. Our qualitative implementation of the social-ecological systems framework allowed us to systematically identify important differences between the case studies' governance systems and incorporate other characteristics of these fisheries neglected during the process of data collection (Table 1). These communities exhibit all the social enabling conditions for effective reserve and resource management. Here we discuss possible shortcomings in our analyses as well possible explanations for the lack of effectiveness.

While many ecology studies have used BACI sampling designs and respective analyses (*e.g.* [30]), few conservation studies have done so to evaluate the effect of an intervention (*e.g.* [13, 31, 33, 44]) which has resulted in a call for more robust analyses in conservation science [49, 50]. Our approach to evaluate the temporal and spatial changes provides a more robust measure of reserve effectiveness, and captures previously described patterns. For example, the rapid increase observed for lobster densities in Isla Natividad on the sixth year (*i.e.* 2012; Fig 2A), occurs a year after the hypoxia events described by [15], which caused mass mortality of sedentary organisms such as abalone and sea urchins, but not lobster and finfish.

While the use of causal inference techniques may help us support evidence-based conservation, spatial connectivity between reserve and control sites, stockpiling, and backstopping may confound the results [33]. Given that we find no clear evidence of reserve effectiveness, one might say that our reserve and control sites are not spatially independent. This would imply that the recovery within the reserve quickly results in recovery outside the protected area. However, indicators show little to no temporal variation (Figs A-D in <u>S1 Text</u>), and it is unlikely that this effect would be observed under current reserve designs, as detailed below.

Our analyses of socioeconomic indicators has three limitations. First, we only look at landings and revenues by landings for communities with and without TURF-reserves. There are a number of other possible indicators that could show a change due to the implementation of the reserve. Notably, one often cited in the literature is additional benefits, such as tourism [51]. However, it is unlikely that the evaluated communities will experience tourism benefits due to their remoteness and the lack of proper infrastructure to sustain tourism. A second limitation of our socioeconomic analysis is that we do not observe effort data, which may mask the effect of the reserve. For example, if catches remain relatively unchanged but fishing effort decreased, that would imply a larger catch per unit effort and thus higher profitability, provided that cost per unit effort does not increase. Likewise, it is possible that fishing effort increased around reserves to maintain the historical levels of landings. A final limitation applies to Maria Elena, where we only observe landings and income for one year after reserve implementation. While one would not expect to observe increased landings or income in such a short period, a spatial closure might cause total catches to decline, especially if effort is held constant.

Lack of evidence of reserve effectiveness is commonly associated to lack of proper enforcement and compliance, as well as capacity shortfalls [41, 42, 52]. However, it is unlikely that the evaluated reserves are subject to these common problems. The reserves are implemented within TURFs, which provide a sense of ownership of resources and promotes sustainable management [23]. The same incentives that ensure sustainable management in a TURF should extend to the reserves that these contain. This is supported by our SES analysis, which suggests that these communities exhibit strong governance and enforcement structures. Instead, the lack of effectiveness observed may be driven by a combination of factors, such as age of the reserves, sub-optimal reserve design, or environmental variation. The next paragraphs provide a detailed discussion of these possible causes.

A first possible explanation for the lack of effectiveness may be the young age of the reserves. Literature shows that age and enforcement are important factors that influence reserve effectiveness [42, 53]. Isla Natividad has the oldest reserves, and our SES analysis suggests that all communities have a well-established community-based enforcement system. With these characteristics, one would expect the reserves to be effective. In fact, the oldest reserves show some positive trends for invertebrate and fish densities, as well as income. Maria Elena and Punta Herrero are relatively young reserves (*i.e.* <6 years old; RS5 in Table 1) and effects may not yet be evident; community-based marine reserves in tropical ecosystems may take six years or more to show a spillover effect [54].

Another key condition for effectiveness is reserve size [42], and the lack of effectiveness can perhaps be attributed to poor ecological coherence in reserve design (*sensu* [55]). In Isla Natividad, the reserves can yield fishery benefits for the abalone fishery [56], however, abalone are less mobile than lobsters, and perhaps the reserves provide enough protection to these sedentary molusks, but not lobsters. Small reserves in the Mediterranean Sea have shown that the effect of a reserve is only observable for species with a home range smaller than the reserve [57]. However, design principles developed for marine reserves in the Caribbean state that reserves "should be more than twice the size of the home range of adults and juveniles", and suggest that reserves seeking to protect spiny lobsters should have at least 14 km across [58]. As shown in the SES analysis, the size of the marine reserves appears small compared to the movement capacity of the main targeted species (RU1, RS3; Table 1). Furthermore, fishers may favor implementation of reserves that pose low fishing costs due to their small size or location. Our analysis of economic data supports this hypothesis, as neither landings nor revenues

showed the expected short-term reductions associated to the first years of reserve implementation [59].

Even if reserves had appropriate sizes and were placed in optimal locations, there are other plausible explanations for the observed patterns. For instance, marine reserves are only likely to provide fisheries benefits if initial population sizes are low and the fishery is poorly managed [60, 61]. Both lobster fisheries were certified by the Marine Stewardship Council and are managed via species-specific minimum catch sizes, seasonal closures, protection of "berried" females, and escapement windows where traps are allowed [62]. It is uncertain whether such a well-managed fishery will experience additional benefits from small marine reserves; reserves implemented in TURFs where fishing pressure is already optimally managed will still show a trade-off between fisheries and conservation objectives [8]. In contrast, invertebrate fisheries have seen declining catches and finfish fisheries are not managed under TURFs, which may explain the positive trends observed. Furthermore, TURFs alone can have greater biomass and richness than areas operating under open access [9]. This might reduce the difference between indicators from the TURF and reserve sites, making it difficult to detect such a small change. Further research should focus on evaluating sites in the reserve, TURF, and open access areas or similar Fish Refuges established without the presence of TURFs where the impact of the reserves might be greater.

Finally, extreme conditions, including prolonged hypoxia, heat waves, and storms have affected both the Pacific and Caribbean regions, with large negative impacts on coastal marine species and ecosystems [63–65]. The coastal ecosystems where these reserves are located have been profoundly affected by these events [15, 66]. Effects of protection might be eliminated by the mortalities associated with these extreme conditions.

While the evaluated reserves have failed to provide clear fishery benefits to date, there are a number of additional ecological, fisheries, and social benefits. Marine reserves provide protection to a wider range of species and vulnerable habitat. Previous research focusing on these specific sites has shown that they serve as an insurance mechanism against uncertainty and errors in fisheries management, as well as mild environmental shocks [14, 15, 67, 68]. Self-regulation of fishing effort can serve as a way to compensate for future declines associated to environmental variation [69]. Furthermore, embarking on a marine conservation project can bring the community together, which promotes social cohesion and builds social capital [37]. Showing commitment to marine conservation and sustainable fishing practices has allowed fishers to have greater bargaining power and leverage over fisheries management [70]. These additional benefits might explain why communities show a positive perception about their performance and continue to support their presence by re-establishing the reserves [38, 71].

In terms of fisheries regulation in Mexico, our work only evaluates Fish Refuges established within TURFs. Future research should aim at evaluating other Fish Refuges established as bot-tom-up processes but without the presence of TURFs (*e.g.* [72]), others established through top-down processes (*i.e.* Ref. [73]), as well as the relationship between governance and effectiveness across this gradient of approaches.

Conclusion

Our objectives were to evaluate the effectiveness of community-based marine reserves implemented under a new regulation, and learning from this process to inform management of these reserves as well as similar processes elsewhere. We do not find clear evidence of an increase in lobster densities or catches, and implementation of reserves did not come at a cost (*i.e.* reduction in catches or revenues). After identifying this lack of effectiveness, we used the SES framework to look for alternative explanations. The communities seem to exhibit all social and governance conditions that would result in reserve effectiveness. However, these reserves may not be large enough to provide the necessary protection that would lead to increases in biomass. For the particular case of the reserves that we evaluate, the possibility of expanding reserves or merging existing polygons into larger areas should be evaluated and proposed to the communities.

With other projects in mind, bottom-up design and implementation processes like the ones in the evaluated reserves must be promoted. However, these should not come at the cost of setting design principles aside. Having full community support surely represents an advantage, but it is important that community-based TURF-reserves meet essential design principles such as size and placement so as to maximize their effectiveness. Furthermore, conservation and advocacy groups should consider the opportunity costs of such interventions (*sensu* [74]) and evaluate the potential of other approaches and alternative investments that may yield similar benefits.

Supporting information

S1 Text. Supplementary text. Additional figures and tables with summary information. Table A with invertebrate sampling effort. Table B with fish sampling effort. Table C with summary of socioeconomic data. Table D with coefficient estimates for biological indicators in Isla Natividad. Table E with coefficient estimates for biological indicators in Maria Elena. Table F with coefficient estimates for biological indicators in Punta Herrero. Table G with coefficient estimates of socioeconomic indicators in Isla Natividad. Table H with coefficient estimates of socioeconomic indicators in Isla Natividad. Table H with coefficient estimates of socioeconomic indicators in Maria Elena. Fig A with time series of mean annual lobster density for each community. Fig B with mean annual invertebrate densities for each community. Fig C with mean annual fish biomass for each community. Fig D with mean annual fish density for each community. Fig E with time series of socioeconomic indicators. Table I with a checklist of invertebrate species. Table J with a checklist of fish species. (PDF)

Acknowledgments

The authors wish to acknowledge Imelda Amador for contributions on the governance data, as well as pre-processing biological data. This study would have not been possible without the effort by members of the fishing communities here mentioned, who participated in the data-collection process. The authors would like to thank comments by three reviewers that significantly improved the quality of our work.

Author Contributions

- **Conceptualization:** Juan Carlos Villaseñor-Derbez, Eréndira Aceves-Bueno, Stuart Fulton, Alvin Suarez, Arturo Hernández-Velasco, Jorge Torre.
- Data curation: Juan Carlos Villaseñor-Derbez, Arturo Hernández-Velasco.
- Formal analysis: Juan Carlos Villaseñor-Derbez, Eréndira Aceves-Bueno.
- **Funding acquisition:** Stuart Fulton, Alvin Suarez, Arturo Hernández-Velasco, Jorge Torre, Fiorenza Micheli.
- Investigation: Juan Carlos Villaseñor-Derbez, Eréndira Aceves-Bueno, Alvin Suarez, Arturo Hernández-Velasco, Jorge Torre.
- Methodology: Juan Carlos Villaseñor-Derbez, Eréndira Aceves-Bueno.

Project administration: Stuart Fulton, Alvin Suarez, Arturo Hernández-Velasco, Jorge Torre, Fiorenza Micheli.

Resources: Juan Carlos Villaseñor-Derbez, Jorge Torre, Fiorenza Micheli.

Supervision: Jorge Torre, Fiorenza Micheli.

Validation: Juan Carlos Villaseñor-Derbez.

Visualization: Juan Carlos Villaseñor-Derbez.

Writing - original draft: Juan Carlos Villaseñor-Derbez, Eréndira Aceves-Bueno.

Writing – review & editing: Juan Carlos Villaseñor-Derbez, Stuart Fulton, Alvin Suarez, Arturo Hernández-Velasco, Jorge Torre, Fiorenza Micheli.

References

- Pauly D, Watson R, Alder J. Global trends in world fisheries: impacts on marine ecosystems and food security. Philosophical Transactions of the Royal Society B: Biological Sciences. 2005; 360(1453):5– 12. https://doi.org/10.1098/rstb.2004.1574
- Worm B, Barbier EB, Beaumont N, Duffy JE, Folke C, Halpern BS, et al. Impacts of biodiversity loss on ocean ecosystem services. Science. 2006; 314(5800):787–790. https://doi.org/10.1126/science. 1132294 PMID: 17082450
- Halpern BS, Walbridge S, Selkoe KA, Kappel CV, Micheli F, D'Agrosa C, et al. A global map of human impact on marine ecosystems. Science. 2008; 319(5865):948–952. <u>https://doi.org/10.1126/science.</u> 1149345 PMID: 18276889
- Costello C, Ovando D, Hilborn R, Gaines SD, Deschenes O, Lester SE. Status and solutions for the world's unassessed fisheries. Science. 2012; 338(6106):517–520. <u>https://doi.org/10.1126/science.</u> 1223389 PMID: 23019613
- Jacquet J, Pauly D. Funding Priorities: Big Barriers to Small-Scale Fisheries. Conservation Biology. 2008; 22(4):832–835. https://doi.org/10.1111/j.1523-1739.2008.00978.x PMID: 18637910
- Afflerbach JC, Lester SE, Dougherty DT, Poon SE. A global survey of TURF-reserves, Territorial Use Rights for Fisheries coupled with marine reserves. Global Ecology and Conservation. 2014; 2:97–106. https://doi.org/10.1016/j.gecco.2014.08.001
- Gelcich S, Donlan CJ. Incentivizing biodiversity conservation in artisanal fishing communities through territorial user rights and business model innovation. Conserv Biol. 2015; 29(4):1076–1085. <u>https://doi.org/10.1111/cobi.12477</u> PMID: 25737027
- Lester S, McDonald G, Clemence M, Dougherty D, Szuwalski C. Impacts of TURFs and marine reserves on fisheries and conservation goals: theory, empirical evidence, and modeling. BMS. 2017; 93(1):173–198. https://doi.org/10.5343/bms.2015.1083
- Gelcich S, Godoy N, Prado L, Castilla JC. Add-on conservation benefits of marine territorial user rights fishery policies in central Chile. Ecol Appl. 2008; 18(1):273–281. <u>https://doi.org/10.1890/06-1896.1</u> PMID: 18372572
- Costello C, Kaffine DT. Marine protected areas in spatial property-rights fisheries. Australian Journal of Agricultural and Resource Economics. 2010; 54(3):321–341. https://doi.org/10.1111/j.1467-8489.2010. 00495.x
- McCay BJ, Micheli F, Ponce-Díaz G, Murray G, Shester G, Ramirez-Sanchez S, et al. Cooperatives, concessions, and co-management on the Pacific coast of Mexico. Marine Policy. 2014; 44:49–59. https://doi.org/10.1016/j.marpol.2013.08.001
- Halpern BS, Warner RR. Marine reserves have rapid and lasting effects. Ecology Letters. 2002; 5 (3):361–366. https://doi.org/10.1046/j.1461-0248.2002.00326.x
- Lester S, Halpern B, Grorud-Colvert K, Lubchenco J, Ruttenberg B, Gaines S, et al. Biological effects within no-take marine reserves: a global synthesis. Mar Ecol Prog Ser. 2009; 384:33–46. https://doi. org/10.3354/meps08029
- Roberts CM, OLeary BC, McCauley DJ, Cury PM, Duarte CM, Lubchenco J, et al. Marine reserves can mitigate and promote adaptation to climate change. Proc Natl Acad Sci USA. 2017; 114(24):6167– 6175. https://doi.org/10.1073/pnas.1701262114 PMID: 28584096

- Micheli F, Saenz-Arroyo A, Greenley A, Vazquez L, Espinoza Montes JA, Rossetto M, et al. Evidence that marine reserves enhance resilience to climatic impacts. PLoS ONE. 2012; 7(7):e40832. <u>https://doi.org/10.1371/journal.pone.0040832</u> PMID: 22855690
- Krueck NC, Ahmadia GN, Possingham HP, Riginos C, Treml EA, Mumby PJ. Marine reserve targets to sustain and rebuild unregulated fisheries. PLoS Biol. 2017; 15(1):e2000537. https://doi.org/10.1371/ journal.pbio.2000537 PMID: 28056064
- Gelcich S, Fernández M, Godoy N, Canepa A, Prado L, Castilla JC. Territorial user rights for fisheries as ancillary instruments for marine coastal conservation in chile. Conserv Biol. 2012; 26(6):1005–1015. https://doi.org/10.1111/j.1523-1739.2012.01928.x PMID: 22971114
- Smallhorn-West PF, Bridge TCL, Malimali S, Pressey RL, Jones GP. Predicting impact to assess the efficacy of community-based marine reserve design. Conserv Lett. 2018; p. e12602.
- NOM-049-SAG/PESC. NORMA Oficial Mexicana NOM-049-SAG/PESC-2014, Que determina el procedimiento para establecer zonas de refugio para los recursos pesqueros en aguas de jurisdicción federal de los Estados Unidos Mexicanos. DOF. 2014.
- 20. Johannes RE. The renaissance of community-based marine resource management in Oceania. Annual Review of Ecology and Systematics. 2002; 33(1):317–340. https://doi.org/10.1146/annurev.ecolsys.33. 010802.150524
- 21. Bohnsack JA, Ault JS, Causey B. Why have no-take marine protected areas? In: American Fisheries Society Symposium. vol. 42; 2004. p. 185–193.
- Beger M, Harborne AR, Dacles TP, Solandt JL, Ledesma GL. A framework of lessons learned from community-based marine reserves and its effectiveness in guiding a new coastal management initiative in the Philippines. Environ Manage. 2004; 34(6):786–801. https://doi.org/10.1007/s00267-004-0149-z PMID: 15633043
- 23. McCay B. Territorial use rights in fisheries of the northern Pacific coast of Mexico. BMS. 2017; 93 (1):69–81. https://doi.org/10.5343/bms.2015.1091
- 24. DOF. Acuerdo por el que se establece una red de dos Zonas de Refugio Pesquero Parciales Permanentes en aguas marinas de jurisdicción federal adyacentes a Isla Natividad, ubicada en el Municipio de Mulegé, en el Estado de Baja California Sur. Diario Oficial de la Federación. 2018.
- 25. DOF. Acuerdo por el que se establece una red de zonas de refugio pesquero en aguas marinas de jurisdicción federal ubicadas en el área de Sian Ka an, dentro de la Bahía Espíritu Santo en el Estado de Quintana Roo. Diario Oficial de la Federación. 2012.
- 26. DOF. Acuerdo por el que se establece una red de zonas de refugio pesquero en aguas marinas de jurisdicción federal ubicadas en las áreas de Banco Chinchorro y Punta Herrero en el Estado de Quintana Roo. Diario Oficial de la Federación. 2013.
- 27. DOF. Acuerdo por el que se amplía la vigencia del similar que establece una red de zonas de refugio pesquero en aguas marinas de jurisdicción federal ubicadas en el área de Sian Ka an, dentro de la Bahía Espíritu Santo en el Estado de Quintana Roo, publicado el 30 de noviembre de 2012. Diario Oficial de la Federación. 2017.
- Aceves-Bueno E, Cornejo-Donoso J, Miller SJ, Gaines SD. Are Territorial Use Rights in Fisheries (TURFs) sufficiently large? Marine Policy. 2017; 78(1):189–195. https://doi.org/10.1016/j.marpol.2017. 01.024
- Ostrom E. A General Framework for Analyzing Sustainability of Social-Ecological Systems. Science. 2009; 325(5939):419–422. https://doi.org/10.1126/science.1172133 PMID: 19628857
- Stewart-Oaten A, Murdoch WW, Parker KR. Environmental impact assessment: "pseudoreplication" in time? Ecology. 1986; 67(4):929–940. https://doi.org/10.2307/1939815
- Francini-Filho RB, Moura RL. Evidence for spillover of reef fishes from a no-take marine reserve: An evaluation using the before-after control-impact (BACI) approach. Fisheries Research. 2008; 93 (3):346–356. https://doi.org/10.1016/j.fishres.2008.06.011
- De Palma A, Sanchez Ortiz K, Martin PA, Chadwick A, Gilbert G, Bates AE, et al. Challenges With Inferring How Land-Use Affects Terrestrial Biodiversity: Study Design, Time, Space and Synthesis. Advances in ecological research. 2018; https://doi.org/10.1016/bs.aecr.2017.12.004
- Kerr LA, Kritzer JP, Cadrin SX. Strengths and limitations of before–after–control–impact analysis for testing the effects of marine protected areas on managed populations. ICES Journal of Marine Science. 2019; https://doi.org/10.1093/icesjms/fsz014
- Villaseñor-Derbez JC, Faro C, Wright M, Martínez J, Fitzgerald S, Fulton S, et al. A user-friendly tool to evaluate the effectiveness of no-take marine reserves. PLOS ONE. 2018; 13(1):1–21.
- 35. Suman CS, Saenz-Arroyo A, Dawson C, Luna MC. Manual de Instruccion de Reef Check California: Guia de instruccion para el monitoreo del bosque de sargazo en la Peninsula de Baja California. Pacific Palisades, CA, USA: Reef Check Foundation; 2010.

- Fulton S, Caamal-Madrigal J, Aguilar-Perera A, Bourillón L, Heyman WD. Marine Conservation Outcomes are More Likely when Fishers Participate as Citizen Scientists: Case Studies from the Mexican Mesoamerican Reef. CSTP. 2018; 3(1). https://doi.org/10.5334/cstp.118
- 37. Fulton S, Hernandez-Velasco A, Suarez-Castillo A, Fernandez-Rivera Melo F, Rojo M, Saenz-Arroyo A, et al. From fishing fish to fishing data: the role of artisanal fishers in conservation and resource management in mexico. In: Salas S, Barragán-Paladines MJ, Chuenpagdee R, editors. Viability and Sustainability of Small-Scale Fisheries in Latin America and The Caribbean. vol. 19 of MARE Publication Series. Cham: Springer International Publishing; 2019. p. 151–175. Available from: http://link.springer.com/10.1007/978-3-319-76078-0_7.
- Ayer A, Fulton S, Caamal-Madrigal JA, Espinoza-Tenorio A. Halfway to sustainability: Management lessons from community-based, marine no-take zones in the Mexican Caribbean. Marine Policy. 2018; 93:22–30. https://doi.org/10.1016/j.marpol.2018.03.008
- 39. OECD. Inflation CPI; 2017. Available from: https://data.oecd.org/price/inflation-cpi.htm.
- Basurto X, Gelcich S, Ostrom E. The social–ecological system framework as a knowledge classificatory system for benthic small-scale fisheries. Global Environmental Change. 2013; 23(6):1366–1380. https://doi.org/10.1016/j.gloenvcha.2013.08.001
- Di Franco A, Thiriet P, Di Carlo G, Dimitriadis C, Francour P, Gutiérrez NL, et al. Five key attributes can increase marine protected areas performance for small-scale fisheries management. Sci Rep. 2016; 6(1):38135. https://doi.org/10.1038/srep38135 PMID: 27905533
- Edgar GJ, Stuart-Smith RD, Willis TJ, Kininmonth S, Baker SC, Banks S, et al. Global conservation outcomes depend on marine protected areas with five key features. Nature. 2014; 506(7487):216–220. https://doi.org/10.1038/nature13022 PMID: 24499817
- 43. Card D, Krueger AB. Minimum Wages and Employment: A Case Study of theFast-Food Industry in New Jersey and Pennsylvania. AER. 1994; 84(4):772–793.
- 44. Moland E, Olsen EM, Knutsen H, Garrigou P, Espeland SH, Kleiven AR, et al. Lobster and cod benefit from small-scale northern marine protected areas: inference from an empirical before-after control-impact study. Proceedings of the Royal Society B: Biological Sciences. 2013; 280(1754):20122679–20122679. https://doi.org/10.1098/rspb.2012.2679 PMID: 23303544
- **45.** Zeileis A. Econometric Computing with HC and HAC Covariance Matrix Estimators. J Stat Softw. 2004; 11(10). https://doi.org/10.18637/jss.v011.i10
- R Core Team. R: A Language and Environment for Statistical Computing; 2018. Available from: https://www.R-project.org/.
- Leslie HM, Basurto X, Nenadovic M, Sievanen L, Cavanaugh KC, Cota-Nieto JJ, et al. Operationalizing the social-ecological systems framework to assess sustainability. Proc Natl Acad Sci U S A. 2015; 112(19):5979–5984. https://doi.org/10.1073/pnas.1414640112 PMID: 25918372
- Jupiter SD, Epstein G, Ban NC, Mangubhai S, Fox M, Cox M. A social–ecological systems approach to assessing conservation and fisheries outcomes in fijian locally managed marine areas. Soc Nat Resour. 2017; 30(9):1096–1111. https://doi.org/10.1080/08941920.2017.1315654
- Guidetti P. The importance of experimental design in detecting the effects of protection measures on fish in Mediterranean MPAs. Aquatic Conserv: Mar Freshw Ecosyst. 2002; 12(6):619–634. https://doi. org/10.1002/aqc.514
- Ferraro PJ, Pattanayak SK. Money for nothing? A call for empirical evaluation of biodiversity conservation investments. PLoS Biol. 2006; 4(4):e105. https://doi.org/10.1371/journal.pbio.0040105 PMID: 16602825
- Viana DF, Halpern BS, Gaines SD. Accounting for tourism benefits in marine reserve design. PLoS ONE. 2017; 12(12):e0190187. https://doi.org/10.1371/journal.pone.0190187 PMID: 29267364
- Gill DA, Mascia MB, Ahmadia GN, Glew L, Lester SE, Barnes M, et al. Capacity shortfalls hinder the performance of marine protected areas globally. Nature. 2017; 543(7647):665–669. https://doi.org/10. 1038/nature21708 PMID: 28329771
- Babcock RC, Shears NT, Alcala AC, Barrett NS, Edgar GJ, Lafferty KD, et al. Decadal trends in marine reserves reveal differential rates of change in direct and indirect effects. Proc Natl Acad Sci USA. 2010; 107(43):18256–18261. https://doi.org/10.1073/pnas.0908012107 PMID: 20176941
- da Silva IM, Hill N, Shimadzu H, Soares AMVM, Dornelas M. Spillover effects of a community-managed marine reserve. PLoS ONE. 2015; 10(4):e0111774. <u>https://doi.org/10.1371/journal.pone.0111774</u> PMID: 25927235
- 55. Rees SE, Pittman SJ, Foster N, Langmead O, Griffiths C, Fletcher S, et al. Bridging the divide: Social– ecological coherence in Marine Protected Area network design. Aquatic Conservation: Marine and Freshwater Ecosystems. 2018. https://doi.org/10.1002/aqc.2885

- 56. Rossetto M, Micheli F, Saenz-Arroyo A, Montes JAE, De Leo GA. No-take marine reserves can enhance population persistence and support the fishery of abalone. Can J Fish Aquat Sci. 2015; 72(10):1503–1517. https://doi.org/10.1139/cjfas-2013-0623
- Di Franco A, Plass-Johnson JG, Di Lorenzo M, Meola B, Claudet J, Gaines SD, et al. Linking home ranges to protected area size: The case study of the Mediterranean Sea. Biological Conservation. 2018; 221:175–181. https://doi.org/10.1016/j.biocon.2018.03.012
- Green A, Chollett I, Suarez A, Dahlgren C, Cruz S, Zepeda C, et al. Biophysical Principles for Designing a Network of Replenishment Zones for the Mesoamerican Reef System; 2017.
- Ovando D, Dougherty D, Wilson JR. Market and design solutions to the short-term economic impacts of marine reserves. Fish Fish. 2016; 17(4):939–954. https://doi.org/10.1111/faf.12153
- Hilborn R, Stokes K, Maguire JJ, Smith T, Botsford LW, Mangel M, et al. When can marine reserves improve fisheries management? Ocean and Coastal Management. 2004; 47(3):197–205. <u>https://doi.org/10.1016/j.ocecoaman.2004.04.001</u>.
- Hilborn R, Micheli F, De Leo GA. Integrating marine protected areas with catch regulation. Can J Fish Aquat Sci. 2006; 63(3):642–649. https://doi.org/10.1139/f05-243
- 62. DOF. Norma Oficial Mexicana 006-PESC-1993, para regular el aprovechamiento de todas las especies de langosta en las aguas de Jurisdiccion Federal del Golfo de Mexico y mar Caribe, asi como del Oceano Pacifico incluyendo el Golfo de California. Diario Oficial de la Federación. 1993.
- Cavole LM, Demko AM, Diner RE, Giddings A, Koester I, Pagniello CMLS, et al. Biological Impacts of the 2013–2015 Warm-Water Anomaly in the Northeast Pacific: Winners, Losers, and the Future. Oceanography. 2016; 29(2):273–285. https://doi.org/10.5670/oceanog.2016.32
- Hughes TP, Anderson KD, Connolly SR, Heron SF, Kerry JT, Lough JM, et al. Spatial and temporal patterns of mass bleaching of corals in the Anthropocene. Science. 2018. <u>https://doi.org/10.1126/science.aan8048</u>
- Breitburg D, Levin LA, Oschlies A, Grégoire M, Chavez FP, Conley DJ, et al. Declining oxygen in the global ocean and coastal waters. Science. 2018. <u>https://doi.org/10.1126/science.aam7240</u> PMID: 29301986
- Woodson CB, Micheli F, Boch C, Al-Najjar M, Espinoza A, Hernandez A, et al. Harnessing marine microclimates for climate change adaptation and marine conservation. Conservation Letters. 2018; p. e12609.
- 67. De Leo GA, Micheli F. The good, the bad and the ugly of marine reserves for fishery yields. Philos Trans R Soc Lond, B, Biol Sci. 2015; 370 (1681). https://doi.org/10.1098/rstb.2014.0276 PMID: 26460129
- Aalto EA, Micheli F, Boch CA, Espinoza Montes JA, Woodson CB, De Leo GA. Catastrophic Mortality, Allee Effects, and Marine Protected Areas. The American Naturalist. 0; 0(0):000–000.
- Finkbeiner EM, Micheli F, Saenz-Arroyo A, Vazquez-Vera L, Perafan CA, Cárdenas JC. Local response to global uncertainty: Insights from experimental economics in small-scale fisheries. Global Environmental Change. 2018; 48:151–157. https://doi.org/10.1016/j.gloenvcha.2017.11.010
- Pérez-Ramírez M, Ponce-Díaz G, Lluch-Cota S. The role of MSC certification in the empowerment of fishing cooperatives in Mexico: The case of red rock lobster co-managed fishery. Ocean Coast Manag. 2012; 63:24–29. https://doi.org/10.1016/j.ocecoaman.2012.03.009
- Bennett NJ, Di Franco A, Calò A, Nethery E, Niccolini F, Milazzo M, et al. Local support for conservation is associated with perceptions of good governance, social impacts, and ecological effectiveness. Conservation letters. 2019; p. e12640. https://doi.org/10.1111/conl.12640
- 72. DOF. Acuerdo por el que se establece una red de zonas de refugio en aguas marinas de jurisdicción federal frente a la costa oriental del Estado de Baja California Sur, en el corredor marino de San Cosme a Punta Coyote. Diario Oficial de la Federación. 2012.
- 73. DOF. Acuerdo por el que se establece el área de refugio para la tortuga amarilla (Caretta caretta) en el Golfo de Ulloa, en Baja California Sur. Diario Oficial de la Federación. 2018.
- Smith MD, Lynham J, Sanchirico JN, Wilson JA. Political economy of marine reserves: understanding the role of opportunity costs. Proc Natl Acad Sci USA. 2010; 107(43):18300–18305. <u>https://doi.org/10. 1073/pnas.0907365107</u> PMID: 20133732